
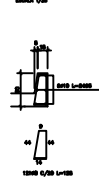


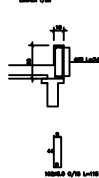
(5X) DET. ARMADURA VIGA PRÉ-MOLDADA-1



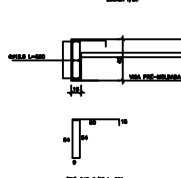
(2X) DET. DO GUARDA RODAS



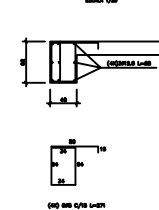
DET. DO GUARDA CORPO



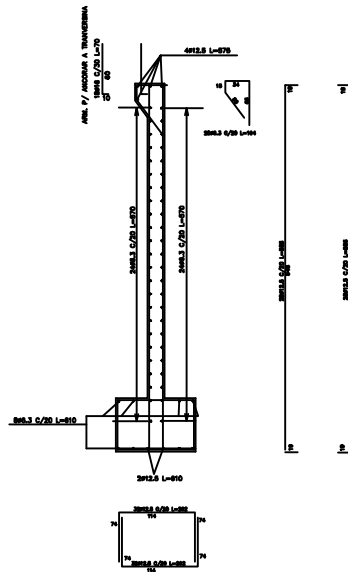
DET. TRANSVERSINA DE ENTRADA E SAIDA NAS VIGAS PRÉ-MOLDADA (2X)



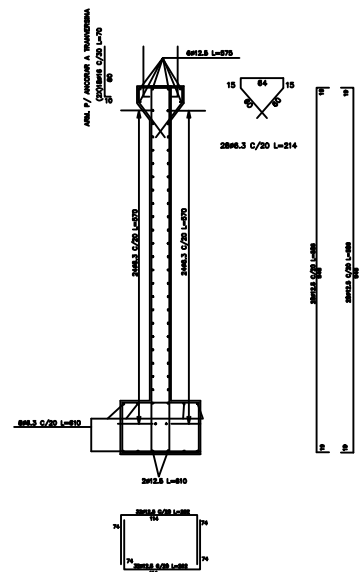
DET. TRANSVERSINA DE ENTRADA E SAIDA ENTRE VIGAS PRÉ-MOLDADA (2X)



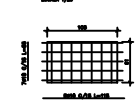
ARMADURA MURO-1 (2X)
ESCALA 1/25



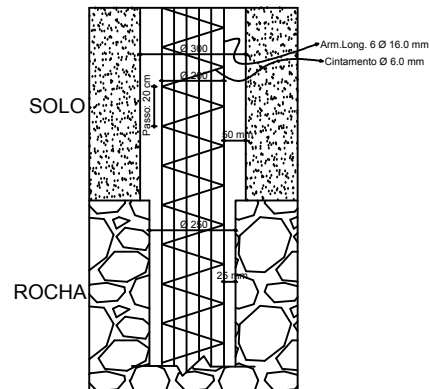
ARMADURA MURO-2 (1X)
ESCALA 1/25



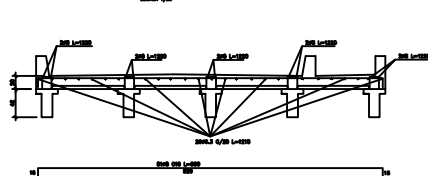
LAJOTA PRÉ-MOLDADA (163X)



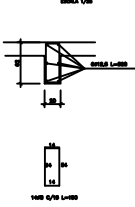
ESTACA RAIZ - CORTE GENÉRICO SEM ESCALA



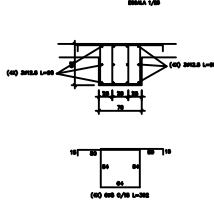
ARMADURA CORTE TRANSVERSAL



DET. TRANSVERSINA CENTRAL (1X) C/ VIGA PRÉ-MOLDADA



DET. TRANSVERSINA CENTRAL (1X) ENTRE VIGAS PRÉ-MOLDADA



QUANT.	DESCRIÇÃO	UNID.	QUANT.	DESCRIÇÃO	UNID.
1	1.000	m	1	1.000	m
2	2.000	m	2	2.000	m
3	3.000	m	3	3.000	m
4	4.000	m	4	4.000	m
5	5.000	m	5	5.000	m
6	6.000	m	6	6.000	m
7	7.000	m	7	7.000	m
8	8.000	m	8	8.000	m
9	9.000	m	9	9.000	m
10	10.000	m	10	10.000	m

NOTAS:
1. AÇO CA-60
2. DIMENSIONES EM CENTÍMETROS, MENOS EXCEÇÕES
3. COBERTAMENTO MÍNIMO DAS ARMADURAS: 1 cm a 2,5 cm para peças pré-moldadas. No 3 cm para peças moldadas in loco.
4. CONCRETO USANDO CEMEX FOR - 30 MPa



PREFEITURA MUNICIPAL DE PELOTAS	
SECRETARIA MUNICIPAL DE DESENVOLVIMENTO RURAL	
PONTE SÃO JOÃO CURTO-ZONA RURAL-6º DISTRITO	
COLÔNIA SÃO JOSÉ - PELOTAS/RS	
PROJETO ESTRUTURAL	
01/02	
ARMADURAS	
1:50 - 1:25	
Engº Antônio Viana - CREA 65.778-D	
FEV / 2017	

Av. Bento Gonçalves, 4224, Centro, Pelotas/RS - Tel: (51) 3333-3333
Site: www.pelotas.rs.gov.br - E-mail: info@pelotas.rs.gov.br